

1F @ last instruction in GS7904

Card 1 Leg 2 Section 2											
	Novice				C	RO		5½ Miles			
Grid L	ines										
Via											
79	04	78	03	78	79	03	80	81	82	04	
2F @	42										

Card 1 Leg 3 Section 3								
Novice	CRO	11½ Miles						

Junctions - enter on the first colour and exit on the last colour

Via

GGY	ΥΥΥΥ	YYy	уΥҮ	ҮҮуу	уYY	YyY	YYY	YYY
YyYy	ууу	уҮуҮ	ΥΥΥ	YYY	YyY	YyY	YYy	уYY

3F @ 58 approach WSW

Card 1 Leg 4 Section 4							
Novice	CRO	7½ Miles					

Junctions

Via

TL LT TR SO TL LT SO TL LT SO TR

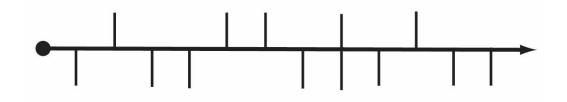
4F @ last instruction in GS9709

Remember NTR and for clarification treat the road running between 9204 0892 and 9211 0893 as a white

Card 1 Leg 5 Section 5							
Novice	CRO	7¼ Miles					

Junctions

Via



5F @ 45 in GS0107 approach SSW

Card 2 Leg 1 Section 6							
Novice	CRO	12¾ Miles					

Spot heights

6S @ 45 in GS0107 depart NE

Via - in order and no others - not to scale



6F @ last instruction

(GS0609)

Anything in brackets () should be avoided

Card 2 Leg 2 Section 7							
Novice	CRO	11¾ Miles					

Crossings - railways, roads, rivers, boundaries, roundabouts

Via - digital & Revised May 2019

0	Ο	0	Α	0	Α	UU	0
0	Α	U	00	U	Α	0	0
7F @ 42	in GS0	999 appro	bach SE				
Via – Revised June 2013							
0	Ο	Α	0	Α	UU	Ο	0
Α	U	00	U	Α	Ο	0	

7F @ 42 in GS0999 approach SE

Card 2 Leg 3 Section 8							
Novice	CRO	5¼ Miles					

Junctions – coded

Via

2012 2018 1915 1220 1820 1820 2012 2012 1220 2018 1820 1915

8F @ telephone in GS0602 approach ESE

Card 2 Leg 4 Section 9							
Novice	CRO	6½ Miles					

Grid square departs

Via

LBRRRBLBTLTBL

9F @ 52 in GS0500 approach E

Card Leg 5 Section 10								
Novice	CRO	9 Miles						

Spot height arithmetic

Via – in order and no others

7 13 17 14 14 6 8

10F @ LC in GS0291 approach WNW

SH29 in GS0291 is between the YYY and yYY junctions

	Card 3 Leg 1 Section 11											
	Nov	ice			С	RO						
Grid lin	es – E	Easting	js & No	orthing	ıs (hav	e a loc	ok at th	e map	legen	d)		
11S @	LC in	GS02	91 dep	oart ES	SE							
Via												
Е	Е	Е	Е	N	N	Ν	Е	Е	Е	Ν	Е	
-	_		-				_		_		_	

11F @ 37 in GS0695 approach W

Card 3 Leg 2 Section 12								
Novice	CRO	9 Miles						

Spot heights – more simple arithmetic

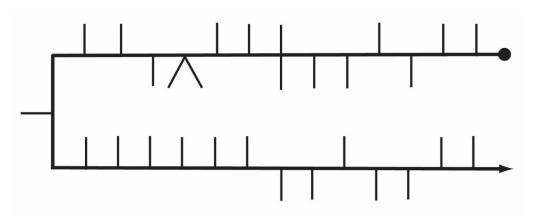
Via – in order and no others

13 9 7 10 13 8 10 1	13	9	7	10	13	8	10	10
---------------------	----	---	---	----	----	---	----	----

12F @ 65 in GS1295 approach NW

Card 3 Leg 3 Section 13						
Novice	CRO	10 Miles				

Via



13F @ 41 in GS1191 approach E

Card 3 Leg 4 Section 14							
Novice	CRO	14 Miles					

Junction colours - strung together broken up by spot heights

Via

OyOOOyyYYYyY 42 YYyyyyyOyOOYOOYOOOyyYYYOOOOyyyyyOOyyyyOOyyOO 33 OOyyyyyyyYYYYyyyyyGG 41 GGy

14F @ R in GS0980 approach NNE

Card 3 Leg 5 Section 15							
Novice	CRO	15¼ Miles					

On your bike!

Via



15F @ 24 in GS9984 approach SW

Card 4 Leg 1 Section 16											
Novice CRO 17½ Miles											
Spot heights – coded as hexadecimal numbers											
16S @ 24 in GS9984 depart NW											
Via - in order and no others											
19 22 1F F 17 11 29 27 22 2D 29 24											
16F @ gate at 888¼ 907½ approach SE											
Card 4 Leg 2 Section 17											
Novice	WUW	17½ Miles									
Schematic tulips											

Key

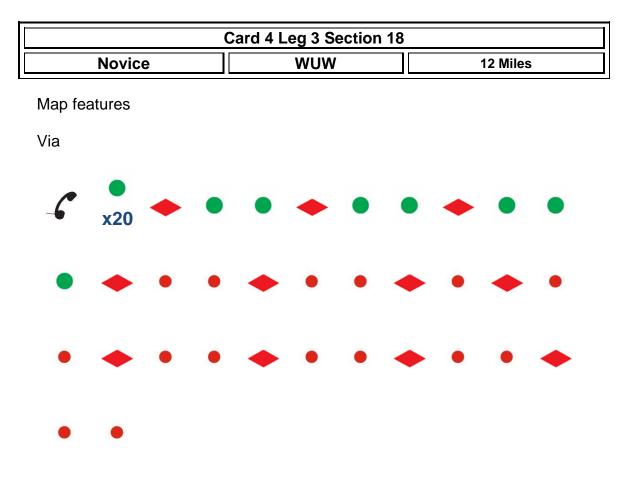
←	→			•				\rightarrow
1	2	3	4	5	6	7	8	9

Via - white roads only

9	6	6	1	5	4	1	1	5	3	6	2	8	3	3	4
6	5	4	3	5	7	1	4	9	6	1	5	3	2	9	3

17F @ @ gate at $851\frac{1}{2}$ 907¹/₂ approach NE

Assume all gates are open



(GS8390)

18F @ K in GS9087 approach NE

Assume all gates are open

Card 4 Leg 4 Section 19											
	Novice			CR	0		12½ Miles				
Overs and Unders and Acrosses and Rounds											
Via											
Α	R	ο	ο	R	ο	ο	R	ο	ο		
R	U	Ο	R	ο	R	U	Ο	Α	ο		

19F @ 18 in GS8879 approach ESE

Card 4 Leg 5 Section 20							
Novice							

Roads?

Via

Y	134	Y	11	1106	1107?	1065	134

(GS8479)

20F @ 13 in GS7795 approach SE